ERASMUS + mobility , Marburg 07-11 of May, 2018

Presentation of the University of Montenegro Maritime Faculty Kotor

Prof. dr Sanja Bauk and Doc. dr Senka Sekularac Ivosevic

Marburg, 2018

Some Facts on Montenegro

- Location: Southeast Europe
- Independent since: 1918 and 2006 -
- Population: 620.000
- Seafarers population: over 6000 (1% of population)
- Charater Control C
- Coastline length: 300 km
- Highest peak at 2,534 m
- Largest lake: Skadar Lake 391 km2
- Deepest canyon: Tara River Canyon 1,300 m
- Biggest bay: Boka Kotorska



Mountain region



Coastal region

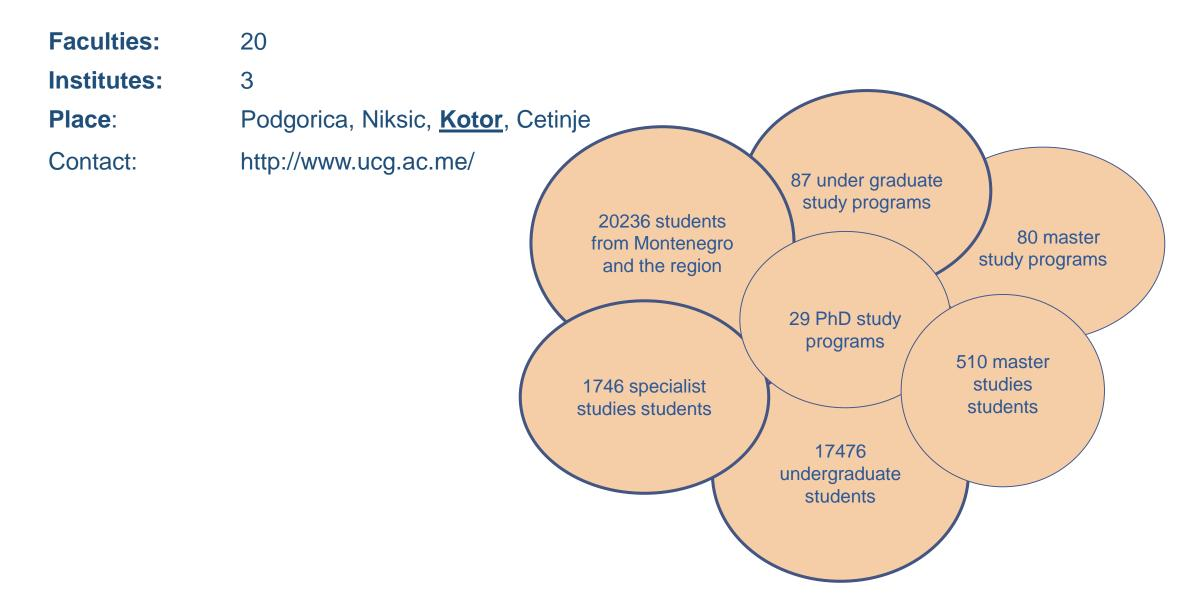


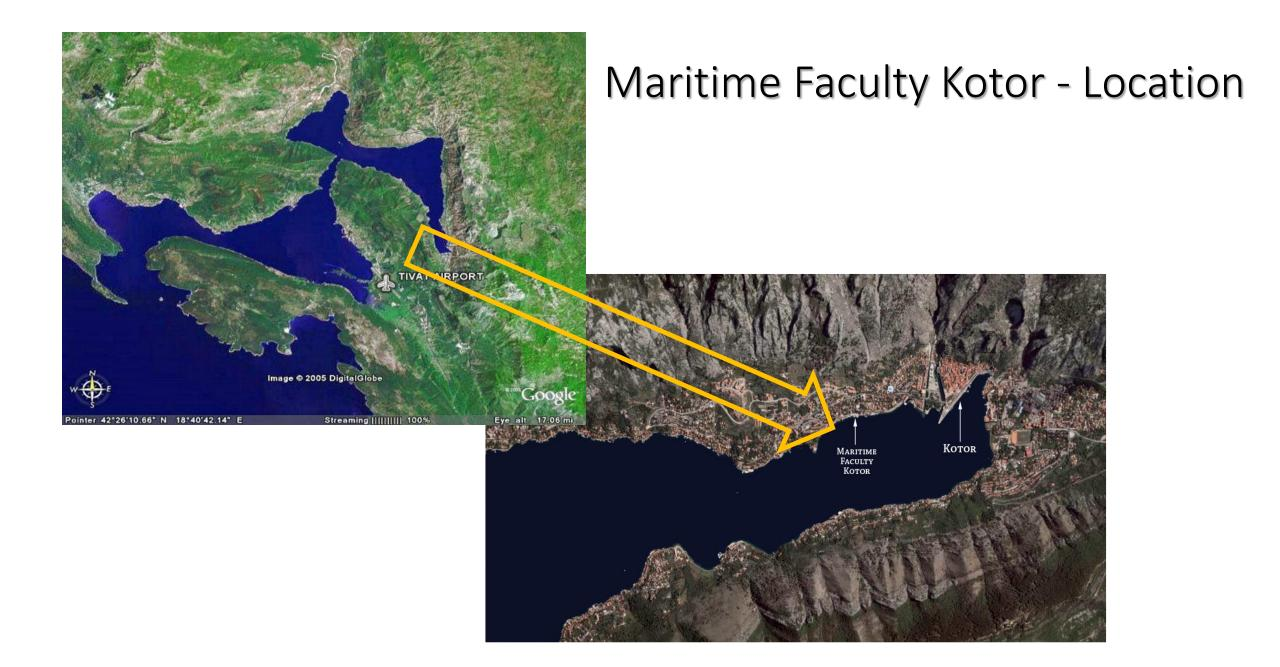







University of Montenegro



















2017 – More than 450 Cruse vessel and more than 500 000 turists









History of maritime education in Montenegro

- There is a material evidence of archaeological importance and archive documents testifying a 9 century old maritime tradition in the Bay of Boka Kotorska southwest part of Montenegro.
- First "schools" for seamen were established in small old towns situated in the Bay of Boka Kotorska, between 16th and the middle of 19th century. The best known of all was the one conducted by Captain Marko Martinović in the years 1697 and 1698, attended by the cadets of Russian emperor, Peter the Great.
- In 1849, Nautical School was established in Kotor, being the first public nautical education institution offering the following courses: Mathematics, Astronomy, Ship Maneuvering, Basic Principles of Shipbuilding, Geography, Commercial Correspondence and Ship Accounting.
- Maritime Faculty in Kotor, as a part of University of Montenegro, continues the tradition of education and training of seafarers in Montenegro.
- □ More than 6000 seafarers today in MNE







Maritime Faculty Kotor

□ Study programs:

BSc programs	(3yrs)	: 4
MSc programs	(1+1yrs)	: 2
PhD programs	(3yrs)	: 2

BSc programs

Marine Engineering Nautical Sciences Maritime Management and Logistics Marine Electrotechnics


□ Students: total 950

Marine Simulators & Equipment

- Navigation simulators
- Engine room simulators
- GMDSS simulator
- Dynamic positioning simulator
- Offshore simulator
- Lifeboat / Liferaft
- **Laboratory equipment**
- Workshop



Student practice – Sailing ship Jadran



Martitime Library

- Alocated from the main building
- Building of historical importance
- More than 15.000 units






Transas NTPro 5000 - classroom







Transas TechSim 5000 - Full mission engine room simulator



Transas TechSim 5000 - Engine room simulator, classroom



Transas TGS 5000- GMDSS simulator







Certificate of Accreditation

autical

Institute

This is to certify that the

University of Montenegro, Maritime Faculty of Kotor

has been accredited as an approved Dynamic Positioning Training Centre in accordance with The Nautical Institute standards to deliver the following courses:

> DP Induction DP Simulator

(Validity: 12th November 2015 to 12th November 2018)

PRESENTED UNDER OUR HANDS AND THE INSTITUTE SEAL:-



The Naurical Institute, 202 Lambeth Road, London, SE1 7LQ, United Kingdom is a registered Charity Number 100246 and Registered as a Company Limited by Guarantee Number 2570030 VAT Number 547 9635 93

1216

Upgrade of Full Mission Navigational bridge simulator

